

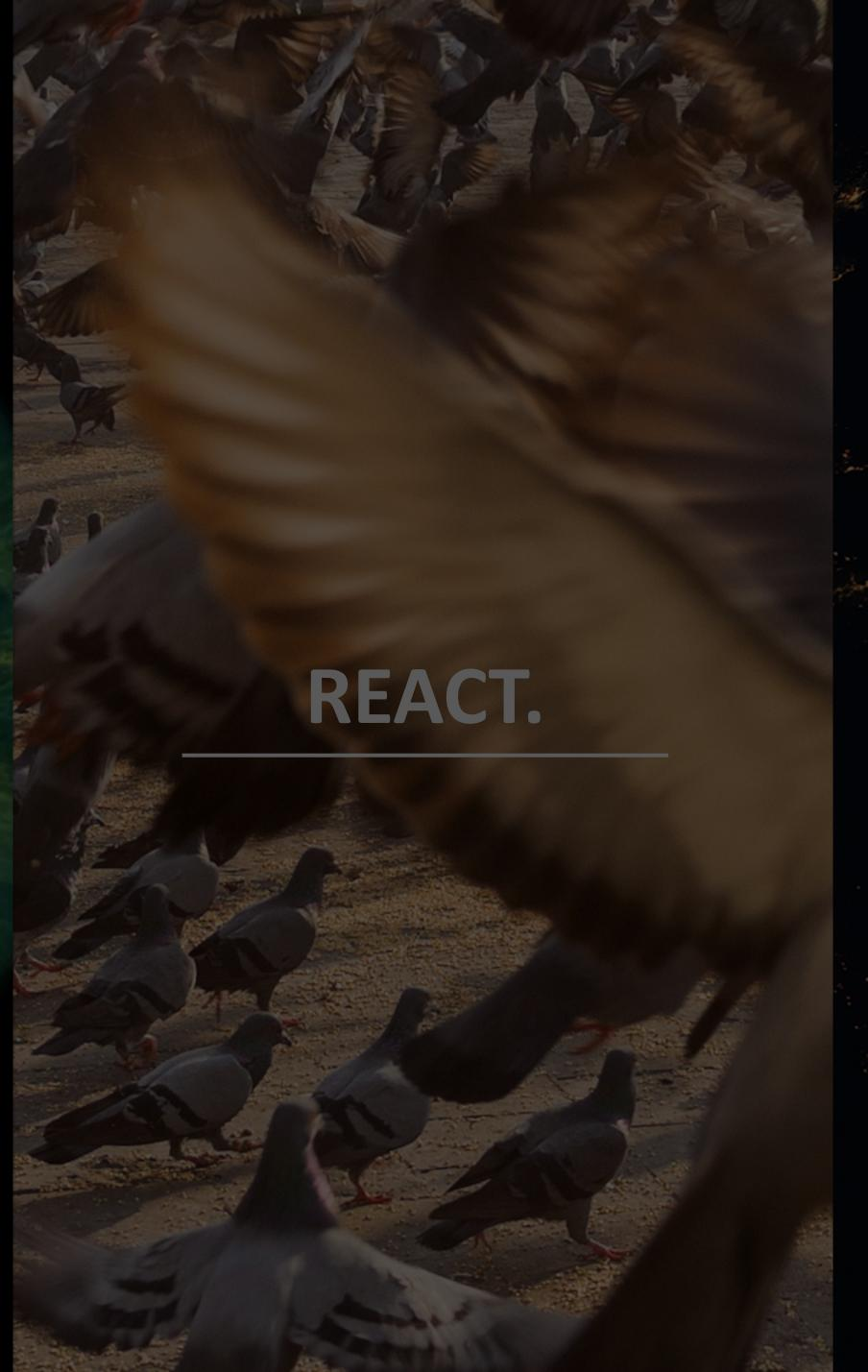






SIBYLLE GIRAUD, VP WIND AND ENVIRONMENTAL PRACTICE, ROBIN RADAR SYSTEMS CHRIS MATTHEWS, SENIOR TECHNICAL SALES, SCARECROW











COMPLETE SITUATIONAL AWARENESS.



radar systems

DETECT.

DETECT UP TO 10KM 360° COVERAGE 24/7 AWARENESS.

A REAL FULL 3D SOLUTION: WE PROVIDE HEIGHT INFORMATION FOR ALL TARGETS.





REALTIME MONITORING OF BIRD BEHAVIOUR.

INCLUDING SIZE, SPEED, HEIGHT, LOCATION AND FLIGHT PATH.





ROBIN RADAR BIRD VIEWER SOFTWARE

INCLUDING SIZE, SPEED, HEIGHT, LOCATION AND FLIGHT PATH.

1001011 radar systems

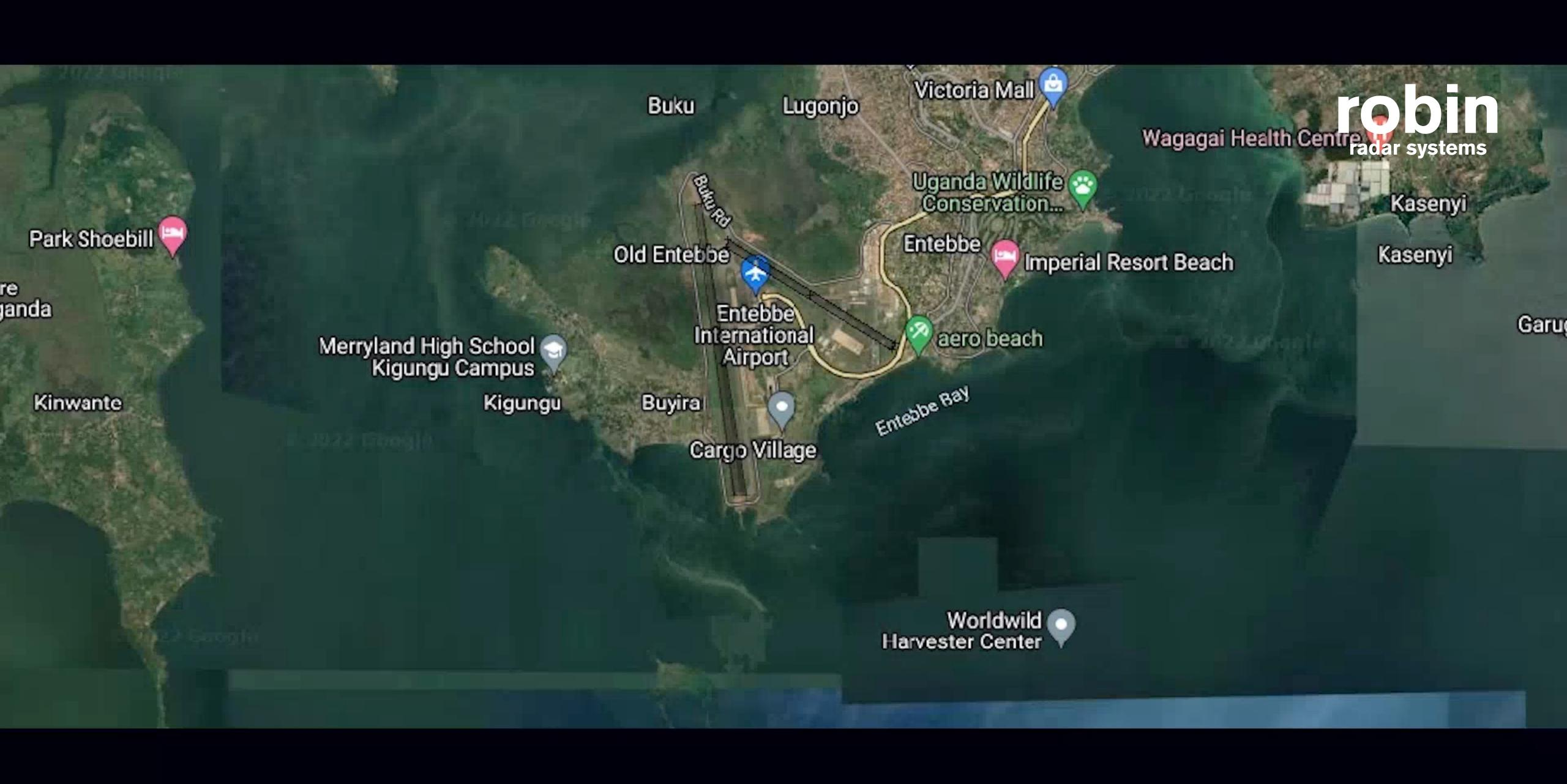


EVERY PROJECT NEEDS A TAILOR MADE SOLUTION.

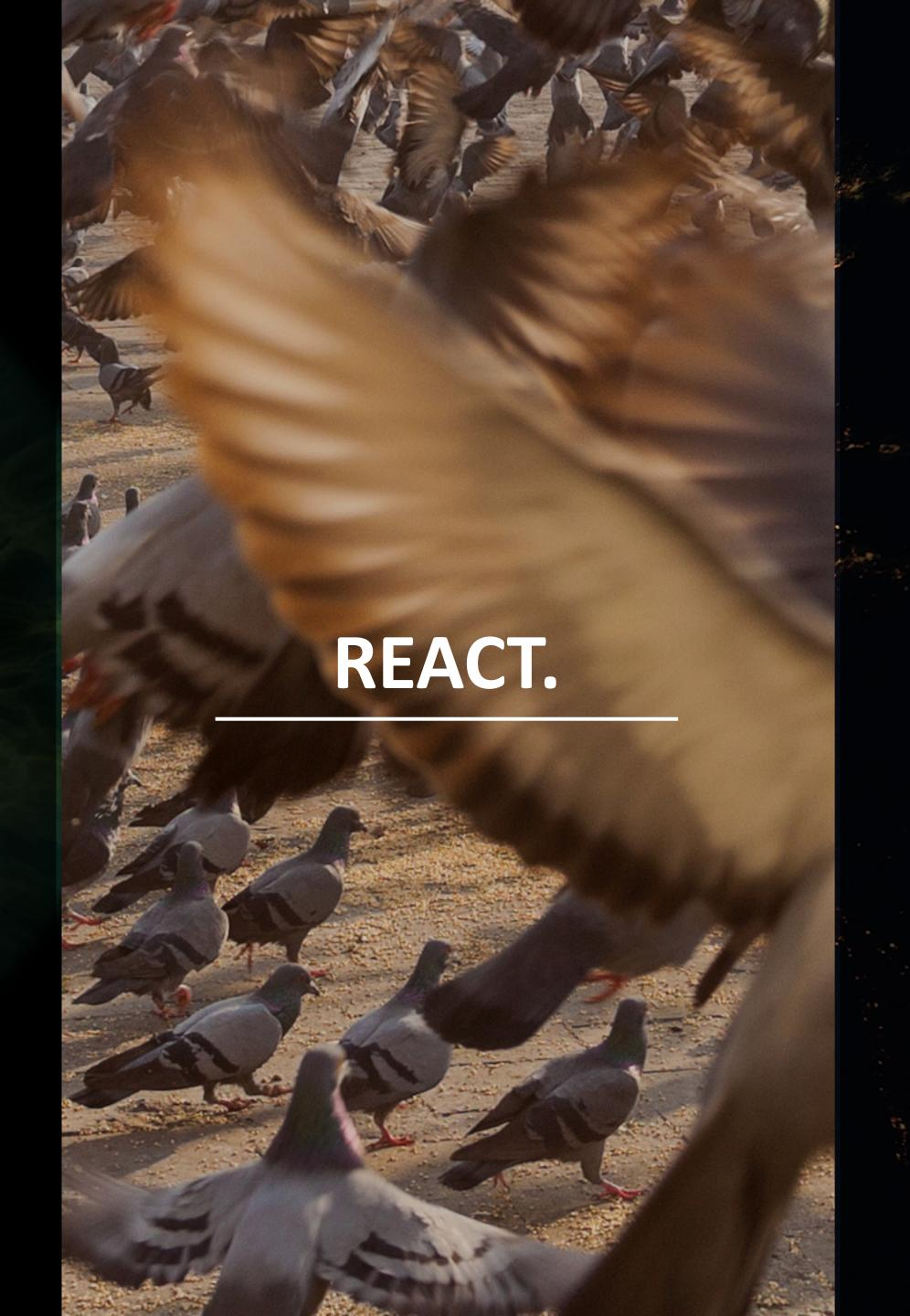
CLEAR LINE OF SIGHT, CONNECTIVITY VIA 4G, STABLE POWER.



















REACT.

SCARECROW DISPERSAL METHOD.

SCARECROW PREMIER 2020





REACT.

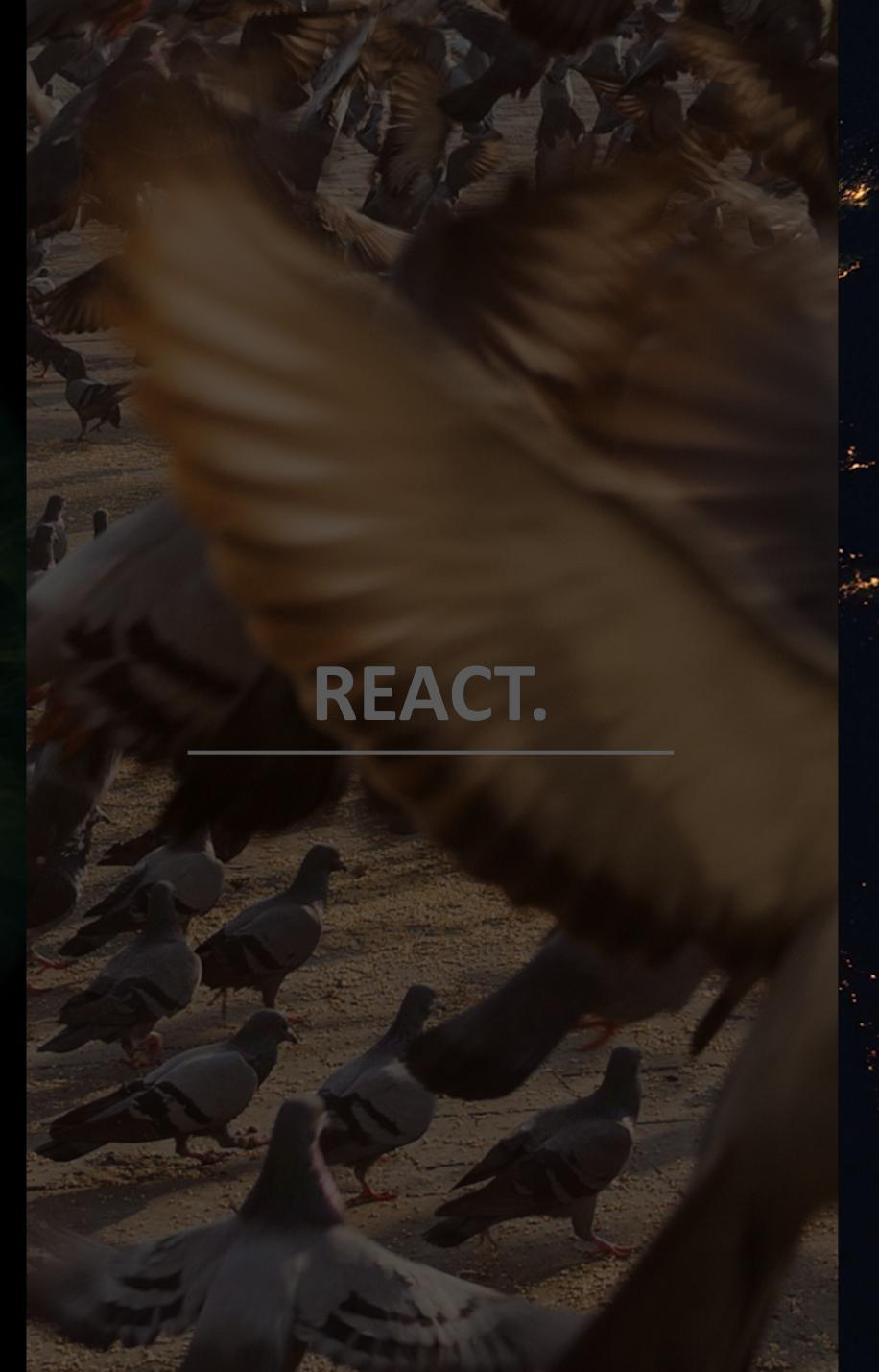
SCARECROMANDE SOFTWARE.

TOUCHSCREEN EVENT & OBSERVATION LOGGING FOR YOUR AIRPORT















3 STRATEGIC DATA ANALYSIS TOOLS.

B.I.R.D. TAB, O.A.R. AND REPORT VIEWER.





SCARECROW B.I.R.D. TAB & O.A.R. SOFTWARE.

REPORTING

SCARECTO X a robin company





ROBIN RADAR REPORT VIEWER SOFTWARE.

REPORTING

1001011 radar systems





PROTECTING AIRPORTS GLOBALLY









































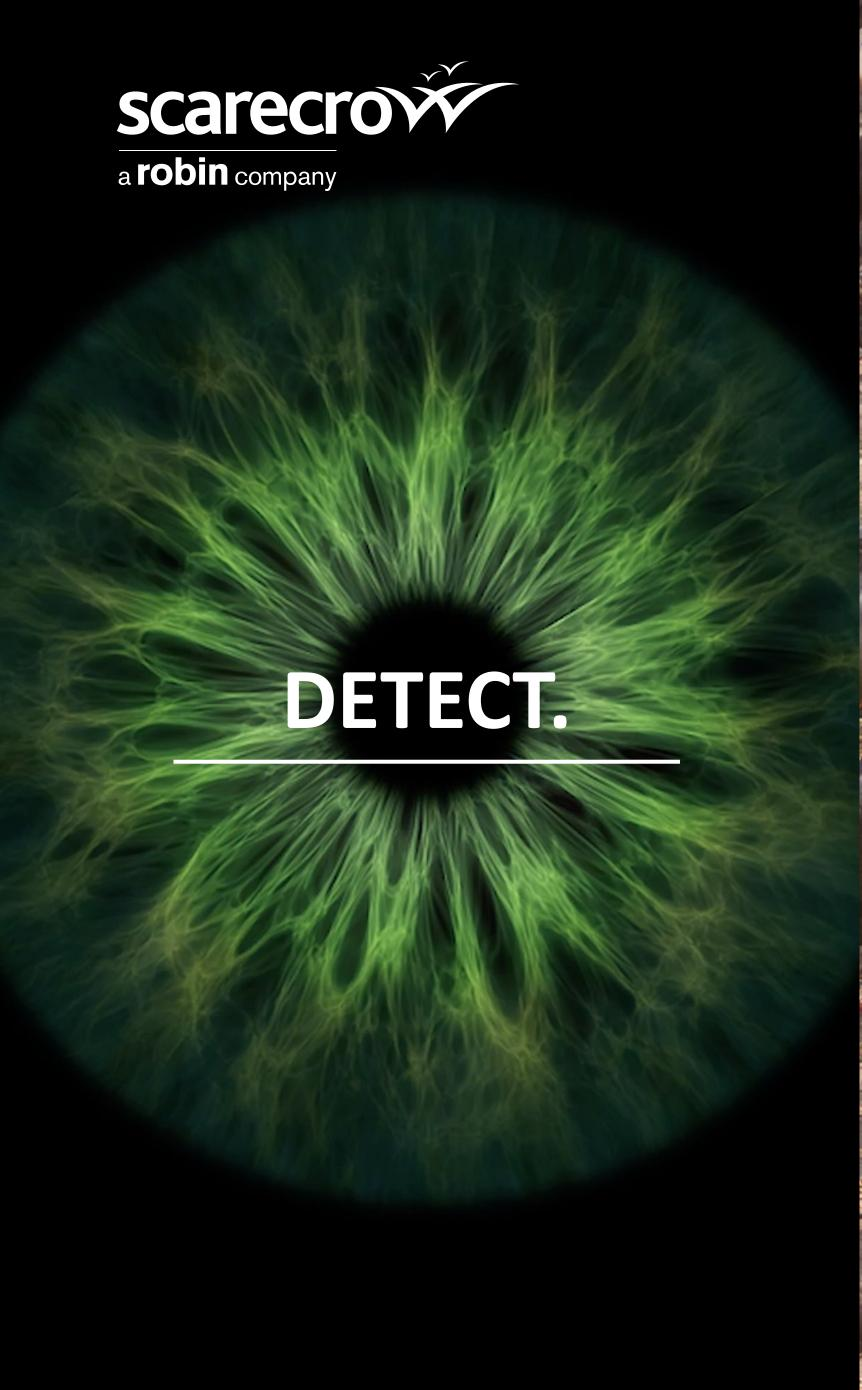


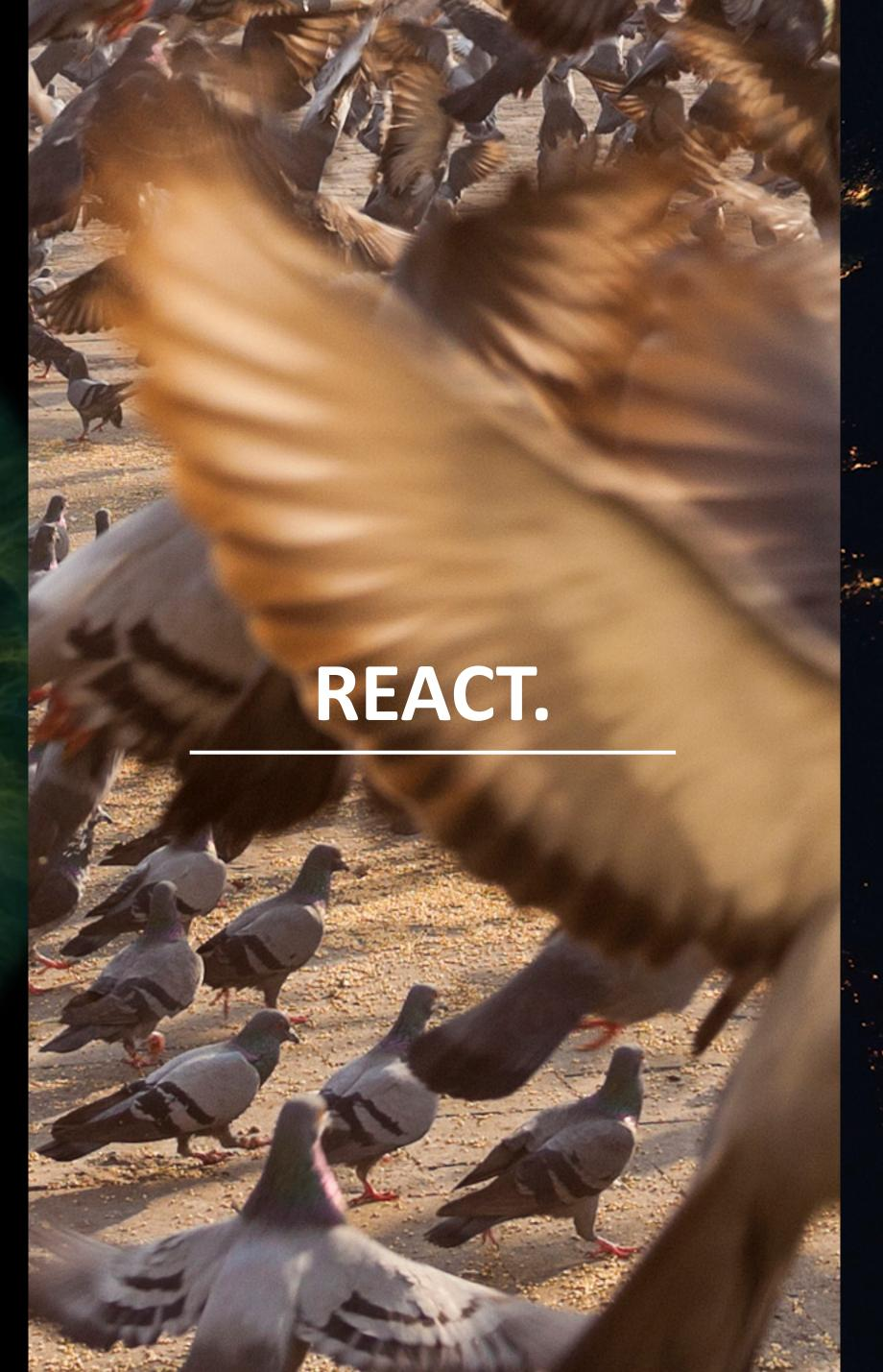


















QUESTIONS

THE NEW STANDARD IN BIRD HAZARD MANAGEMENT.

ANY QUESTIONS? WE ARE HAPPY TO DISCUSS.